Dominion Diamond Corporation

Jay Project – December 2014

Project Overview







Dominion Diamond is the NWT's Largest Mining Company



Dominion owns:

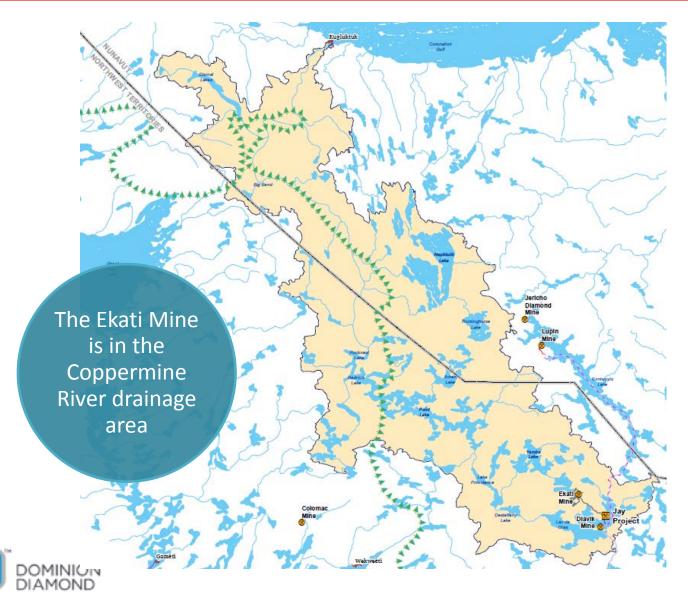
Most of the Ekati Diamond Mine (80%) Part of the Diavik Diamond Mine (40%)

Dominion employs more Northern Aboriginal people than any other mining company in the NWT.



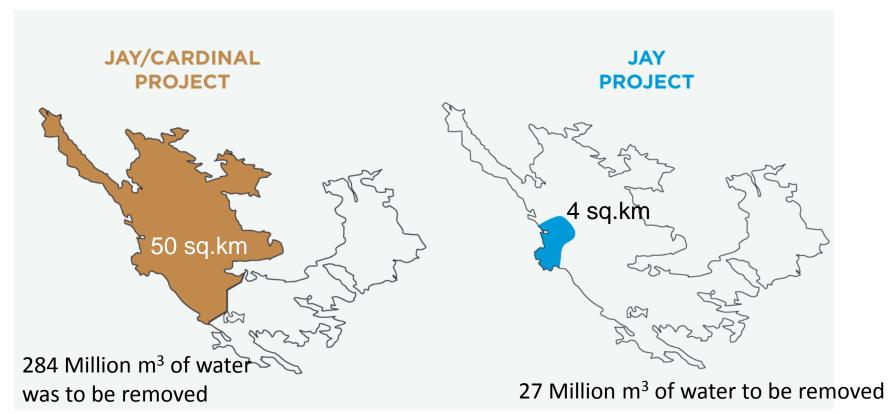


Jay Project - Location





Jay Project – Changes Based on Community Input



The original proposed Jay-Cardinal Project has been revised in response to community engagement.

A smaller Jay Project footprint will reduce environmental disturbance.





Jay Project Design – Mine Life Extension



Extending the existing mine, using existing equipment

The current camp, airstrip, processing plant and Misery haul road will be used for the Jay Project

Other Ekati Mine areas will be reclaimed during mining of the Jay Pipe



Jay Project – Benefits to the NWT and Communities

EMPLOYMENT

- Jay Project extends existing employment opportunities at the Ekati Mine
- New opportunities during operations will be filled by Northern and Northern Aboriginal candidates wherever possible

ECONOMY

- Jay Project continues production at the current Ekati Mine
- Continues GDP contributions to Territorial economy
- Local contracting opportunities during construction and operations

COMMUNITY

- Continuation of IBAs and community development
- Continued support for TK Activities and community programming
- Commitment to Health, Safety, and the Environment





Jay Project Mine Life Extension – Schedule

- ➤ July 2014 Revised Terms of Reference issued for the Jay Project
- Nov 6, 2014 Submission of the Developer's Assessment Report to the MVRB
- Jay Project Information Sessions Dec 2014
- Adequacy Review Underway
- Environmental Assessment Process 2015
- ➤ Water Licence Process 2016
- Construction Summer/Fall 2016
- ➤ Mining Commences 2019/20







Jay Project Information Sessions - Purpose

- Provide Parties with a detailed overview of all aspects of the DAR to assist in the:
 - Review of the document; and,
 - Development of Information Requests.
- Provide clarification or preliminary responses to initial questions from Parties.





Jay Project Developer's Assessment Report







Structure of the Developer's Assessment Report

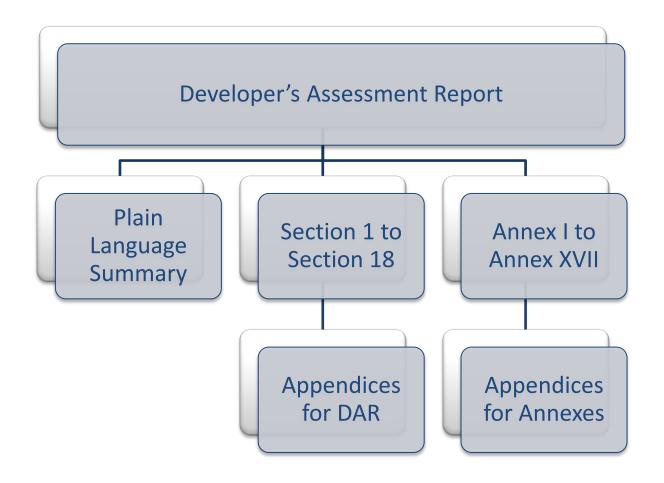
Rationale

- The Terms of Reference document for the Jay Project was issued by the Mackenzie Valley Review Board on July 17, 2014
- This document required the preparation of a "stand alone" Developer's Assessment Report, which will be used to inform all interested parties of the analytical aspects of environmental assessment for the Jay Project
- The Developer's Assessment Report is organized in accordance with Key Lines of Inquiry and Subjects of Note as listed in this Terms of Reference document
- Baseline reports with supporting data are included as Annexes to the Developer's Assessment Report





Overall Organization







Developer's Assessment Report

Main Sections

Printed Copy Location	Section	Title
PLS Binder		Plain Language Summaries (in English, Dene Suline, Tlicho, Weliideh, and Inuinnaqtun)
Binder 1	1	Introduction
	2	Project Alternatives
	3	Project Description
	4	Community, Regulatory, and Public Engagement
	5	Traditional Knowledge
Binder 2	6	Environmental Assessment Approach
	7	Air Quality
	8	Water Quality and Quantity
	9	Fish and Fish Habitat
Binder 3	10	Terrain
	11	Vegetation
	12	Barren-Ground Caribou
	13	Wildlife and Wildlife Habitat
	14	Maximizing Benefits and Minimizing Impacts to Communities
	15	Cultural Aspects
	16	Environmental Effects on Project
	17	Cumulative Effects Summary
	18	Summary and Conclusions



Developer's Assessment Report (continued)

Appendices

Printed Copy Location	Title
Binders 4	DAR Appendices for Sections 1 to 7
Binder 5	DAR Appendices for Sections 8 to 14
Annex Binders 1 and 2	Baseline Reports
Annex Binders 4, 5 and 6	Baseline Report Appendices





