

While you have a moment:

Check out the Closure & Reclamation 101 Introduction Video sent to you ahead of the workshop

Tech issues?

Contact **Rebecca Lafontaine** (+1 819 209 0309 text / rlafontaine@stratossts.com)

Music: Leela Gilday; North Star Calling Album (2019)










2022 Virtual Mackenzie Valley Resource Management Act (MVRMA) Workshop Series: Closure and Reclamation

Day 1 - June 8, 2022









Meet the Team!

Stratos Delivery Team:

Michael van Aanhout, Facilitator **Julia** Ierullo, Notetaker

Rebecca Lafontaine, Tech Support

MVRMA Workshop Planning Committee:

Sarah Elsasser (WLWB) Shelagh Montgomery (MVLWB)

Ryan Fequet (WLWB) Jody Pellissey (WRRB)

Mark Cliffe-Phillips (MVEIRB) Malorey Nirlungayuk (GNWT)

Eileen Marlowe (MVEIRB) **Melissa** Pink (GNWT)

Kate Mansfield (MVEIRB) **Marcy** MacDougall (CIRNAC)

Tanya Lantz (MVLWB) Michelle Lewis (CIRNAC)














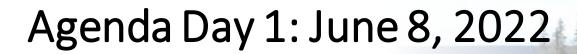
Purpose of the MVRMA Closure and Reclamation Workshop

The purpose of this workshop series is to help familiarize participants with the comanagement and integrated system of land and water management established through the MVRMA.



Share knowledge, ideas and experiences on existing co-management processes with regard to closure and reclamation.

Provide information on current closure and reclamation-related initiatives, projects, and opportunities for engagement.



- 1. Welcome and Introductions
- 2. Keynote Presentation
 Speakers: Andrew Richardson & George Lafferty
- 3. Break
- 4. Considerations for Closure and Reclamation
 Speakers: Meghan Schnurr, Catherine
 Fairbairn, and Lorraine Seale
- 5. Review Day 2 Agenda

Agenda Day 2: June 9, 2022

1. Welcome Back

2. Armchair Discussion: Traditional Knowledge in Closure Planning

Speakers: Rosy Bjornson, Dr. John B. Zoe, and Dr. April Hayward

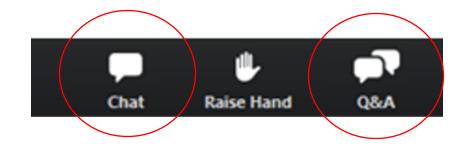
- 3. Break
- 4. Reflections and Looking into the Future: Closure and Reclamation in the Mackenzie Valley

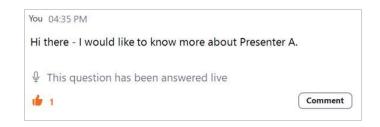
Speakers: Pauline De Jong, Gord Macdonald, and Ryan Fequet

5. Closing

How to engage in our Zoom Webinar Today!

- Chat: Use this for informal conversations; share your info when prompted
- Q&A: Use this for submitting a question for a speaker/panelist <u>at anytime</u>
 - Use the 'thumbs up' button if you agree to someone else's question to vote it up
 - We will not be able to answer all questions during this webinar, but all questions and comments will be reviewed





Perspectives on Closure and Reclamation Processes for Colomac



Andrew RichardsonProject Officer, CIRNAC



George Lafferty
Community Consultation Officer,
CIRNAC



June 8-9, 2022

Presented by: Andrew Richardson and George

Lafferty





Presentation Overview

- ☐ Traditional Land Use
- **☐** Mine History
- **☐** Project History
- □ Project Partnership
- ☐ Capacity Building
- ☐ Project Closure and Celebration

Traditional Land Use

The Indin ("Indian") Lake area has been used extensively by the Tłıcho since time immemorial


Bathurst/Bluenose caribou herds have sustained generations of The hoas a primary food source, as well as providing clothing and shelter

The area was also used extensively for trapping, hunting, fishing and gathering

https://research.tlicho.ca/sites/default/files/we watch everything a methodology for boots on the ground caribou monitoring.pdf







https://gnwt.accesstomemory.org/n-2003-037-0352









Mine History

- Open pit mine
- 10,000 TPD mill
- Average grade 0.05 opt
- 535,000 troy oz recovered
- 35 M tonnes waste rock
- 11 M tonnes tailings



Colomac at Abandonment c. 1999 ...









- Cyanide-impacted tailings ponds
- Poorly constructed tailings dams
- Wind blown tailings
- PHC-impacted soils and lake sediments
- Mill chemical contamination at surface





Crown-Indigenous R

Colomac Remediation Project





Early Care & Maintenance











Building the Partnership













Site Tours & Meetings















Crown-Indig

Colomac Remediation Project

Remedial Action Plan Development

Agenda for the DIAND Evaluation of Remedial Options for Colomac Mine April 9, 10 & 11

April 9, 2003 (9:00 am to 5:00 pm)

- 1. Welcome and Introductions (Marc Lange)
- 2. Colomac Site Update (Scott Mitchell, Octavio Melo, Bill Cody & Emma Pike)
- 3. Objectives and Goals for Colomac (Octavio Melo)
- 4. Evaluation Framework (Lisa Dyer/Giselle Cotta)
- 5. Evaluation Guidelines (Lisa Dyer)
- 6. Understanding of Water Management Problem (Daryl Hockley/John Chapman)





r Cr

Colomac Remediation Project

Remedial Options Planning









Remedial Options Selection Process

Mine Component	Remedial Options Work-out (50% Remedial Action Plan)					Selected Remedial Option		
	Option 1 No Action	Option 2 Technical Option	Option 3 Technical Option	Technical Option	Option 5 Technical or Hybrid Option	75% RAP	90% RAP	Details
Concrete - Mill Pad								•
Concrete – Other Foundations								•
Mine Openings (Vent Raises, Adit)								•
Trenches (REX)								•
Non-Hazardous Waste								



Regulatory Process









Tłıcho – Guided Wildlife Management Program - Caribou Fence Project













Tłıcho - Guided Caribou Management **Program**

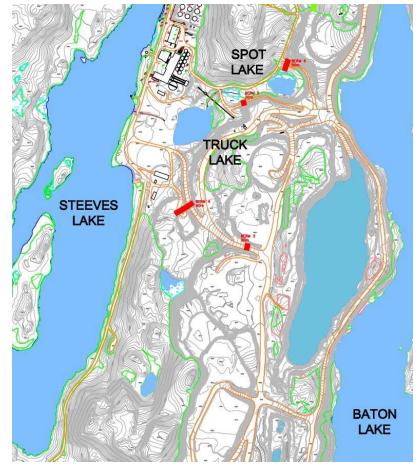








Caribou Pathways







Crown-Indigeno

Colomac Remediation Project

Fish Tasting and Palatability









Capacity Building – OTJ and Mentorship













H&S Training













Tłıcho Science Camps









Project Completion

Commemorative Monument
3 plaques for 3 phases:

- 1. Pre-Development
 - 2. Mine Operations
 - 3. Site remediation & closure











Post Closure Monitoring Program 2012 - present







LTMP Training Program – Awards Ceremony 2017











Let's Hear From You!

Share one abandoned mine that you know of

1

Open a web browser on your phone or computer

2

Go to www.menti.com and Enter code

4978 8639





Let's Hear From You!

What lessons could be learned from the Colomac mine site and be applied elsewhere?




Open a web browser on your phone or computer

2

Go to www.menti.com and Enter code

4978 8639





Let's take a short break!



Considerations for Closure and Reclamation Guest Speakers



Catherine Fairbairn

Environmental Assessment Officer,

Mackenzie Valley Environmental Review

Impact Board



Meghan Schnurr

Senior Technical Advisor,

Wek'èezhìi Land and Water Board



Lorraine Seale
Director, Securities and Project
Assessment,
GNWT Department of Lands

Considering Closure during Environmental Assessment

MVRMA Workshop 2022

Catherine Fairbairn

Senior Environmental Assessment Officer

Mackenzie Valley Environmental Impact Review Board

cfairbairn@reviewboard.ca





What does the Review Board do?

 Environmental assessments in the Mackenzie Valley

 Look at the project and consider what impacts there might be





Review Board Legislative Responsibility



CONSOLIDATION

CODIFICATION

Mackenzie Valley Resource Management Act Loi sur la gestion des ressources de la vallée du Mackenzie

S.C. 1998, c. 25

L.C. 1998, ch. 25

Current to November 21, 2016

Last amended on September 1, 2016

À jour au 21 novembre 2016

Dernière modification le 1 septembre 2016

Published by the Minister of Justice at the following address http://laws-lois.justice.gc.ca Publié par le ministre de la Justice à l'adresse suivante : http://lois-laws.justice.gc.ca

Must consider:

- The environment
- Social, cultural, and economic well-being
- Way of life of Indigenous Peoples



Legacy sites and lasting contamination

Giant

Rayrock

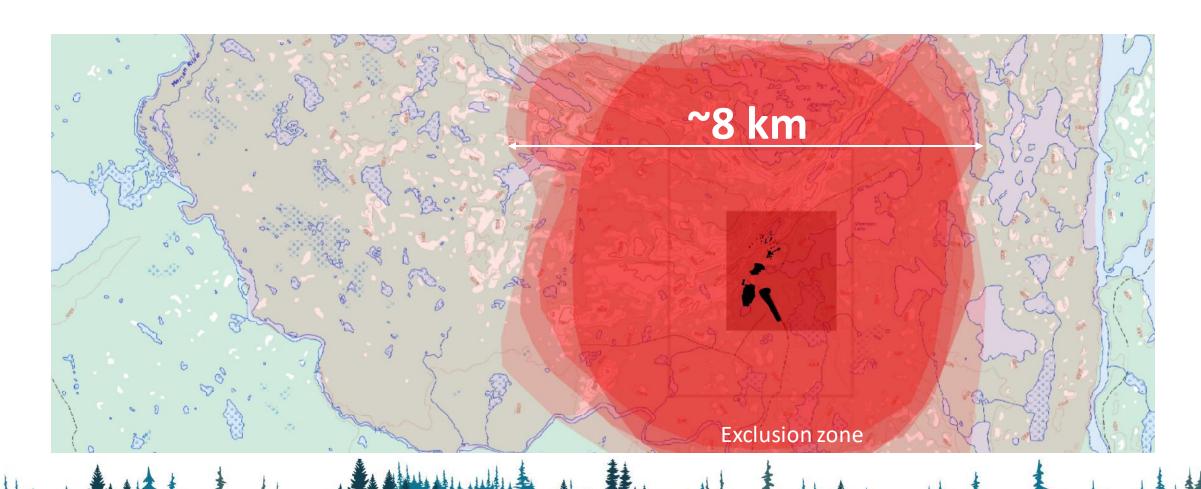
Pine Point



Giant Mine



Rayrock Mine



Pine Point Mine



Challenges of assessing closure in EA

- Closure is a long ways off
- Future conditions are unknown
- Projects change
- Don't want to limit technology choice in the future
- Some projects don't have a closure period





How does the Review Board assess closure?

- High-level, considers
 - Evidence from developer, like a conceptual closure and reclamation plans
 - Evidence from parties about impacts and mitigation during closure

• Focuses on goals and objectives of closure related to:

Sustainable communities and landscape

Lasting well-being

Way of life of Indigenous Peoples

Asking the right questions

Where should waste rock or waste products be stored?

What will the site look like up close and from a distance?

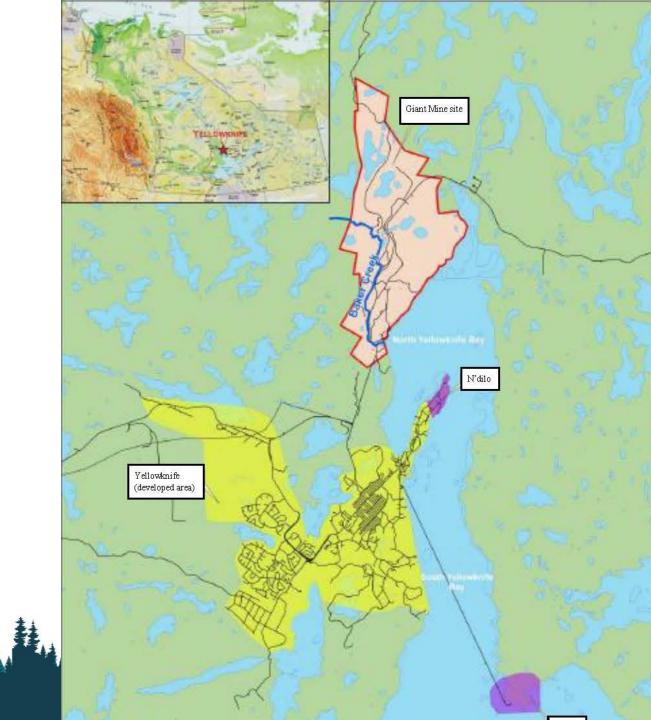
How will the site be used after closure?

Long-term (perpetual) care of infrastructure?

What is the role of local stewardship and monitoring into the future?

Case Study: Giant Mine

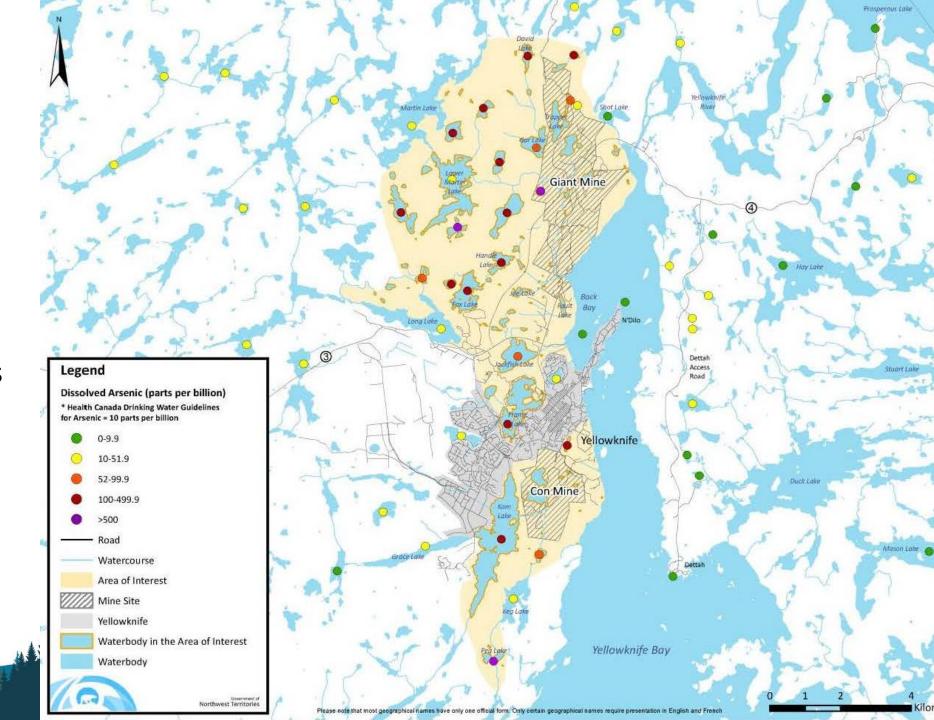
- Gold mine that operated for over
 50 years
- Widespread arsenic contamination
- After bankruptcy, the mine reverted to federal care for closure




"Protect public health.

Keep people safe. Don't
make us live with the
anxiety of the 'what if'"

"...all residents...
deserve to trust that
our health and interests
are looked after by the
responsible entities,
and that the land and
water will not poison
us."



Case Study: Processed Kimberlite storage at Diavik



- Diamond mine on Lac de Gras
- Proposed putting excess tailings in pits







Lessons learned for future EAs











Talk about
what
acceptable
closure looks
like

Support the
LWBs by
helping to
identify
closure goals
and objectives

Alternatives analysis and risk assessment

Be clear about what the permanent features of closure will be

Carefully consider social and cultural impacts



Conclusion



Masì! Thank You!

Catherine Fairbairn cfairbairn@reviewboard.ca



Land and Water Boards of the Mackenzie Valley

Expectations for Closure & Reclamation Planning











Closure and Reclamation

Land and Water Boards of the Mackenzie Valley





Laws, Regulations, and Policy




Mackenzie Valley











What's the LWB Role?


- Set out Licence/Permit requirements
- Approve submissions required by the Licence/Permit
- Determine amount of security deposit




Closure Planning

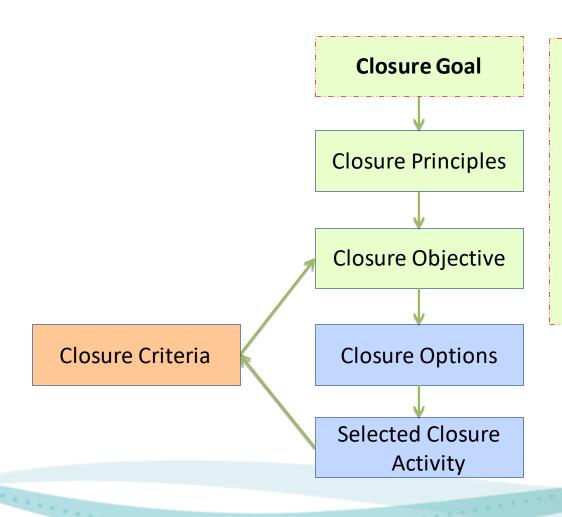
Land and Water Boards of the Mackenzie Valley

- What is a Closure and Reclamation Plan?
- How are closure activities selected?
- What do closure activities aim to achieve?
- How will we know closure has been successful?



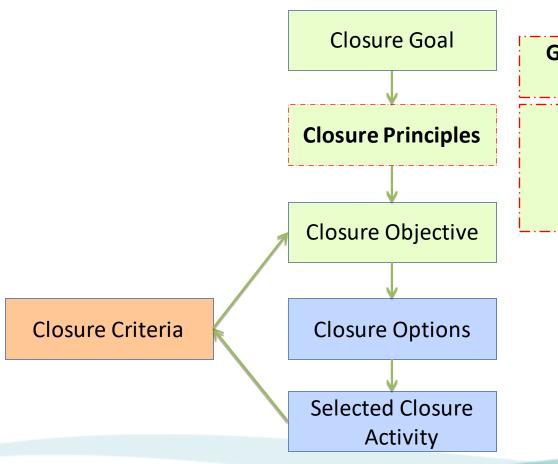






"To return the mine site and affected areas to viable and, wherever practicable, self-sustaining ecosystems that are compatible with a healthy environment and with human activities."

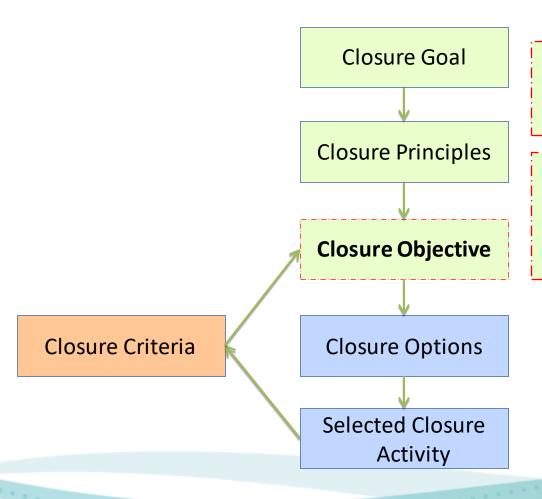




Guide the selection of closure objectives

Physical Stability
Chemical Stability
Future Use
No Long-term Active Care

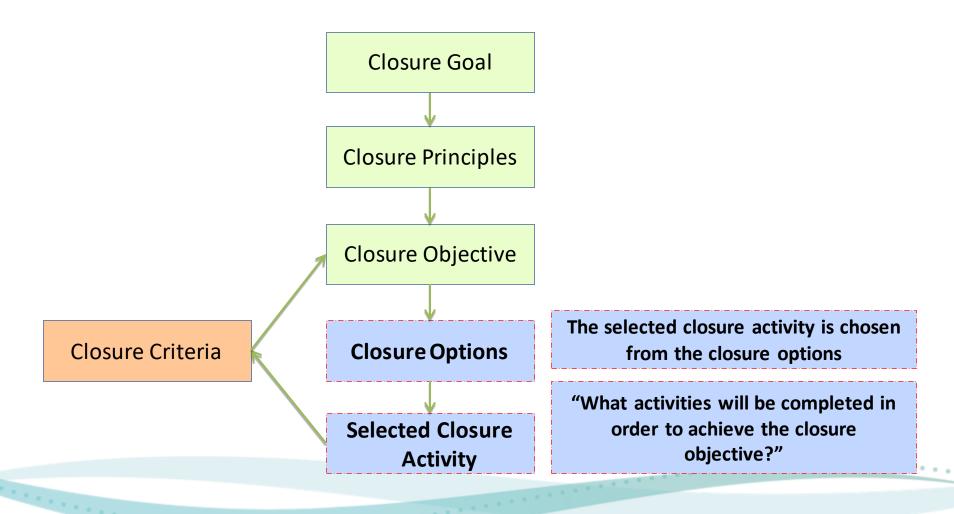




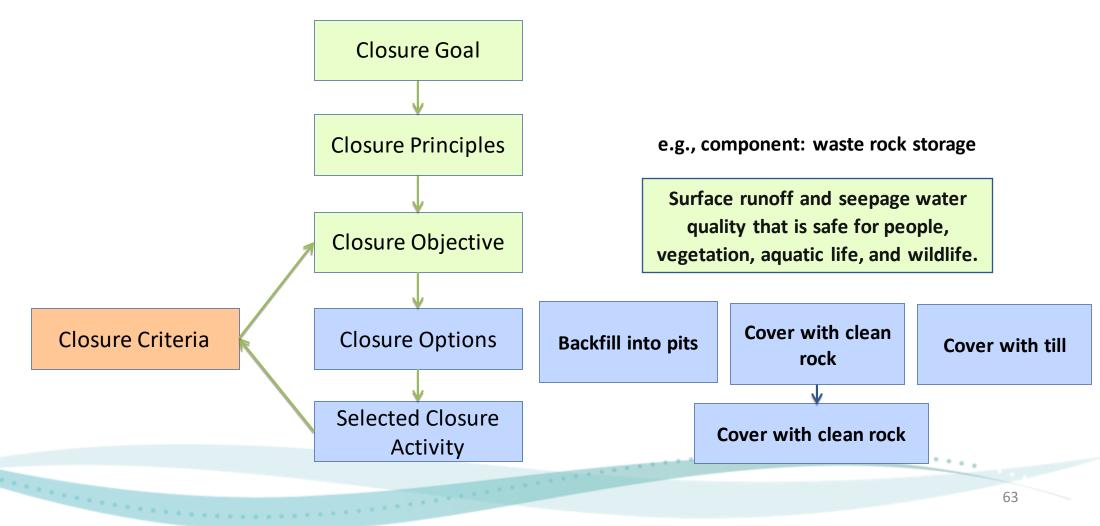
Statements that describe what the selected closure activities are aiming to achieve

e.g., Surface runoff and seepage water quality that is safe for people, vegetation, aquatic life, and wildlife.

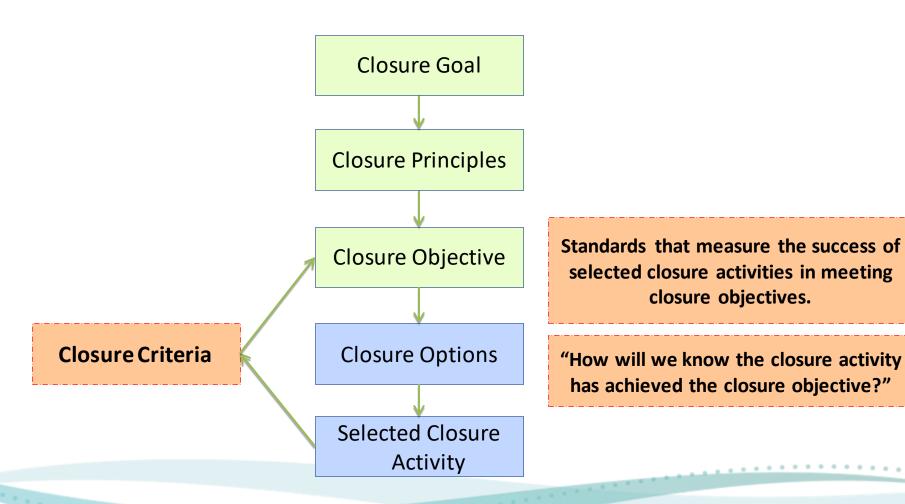
Land and Water Boards of the Mackenzie Valley



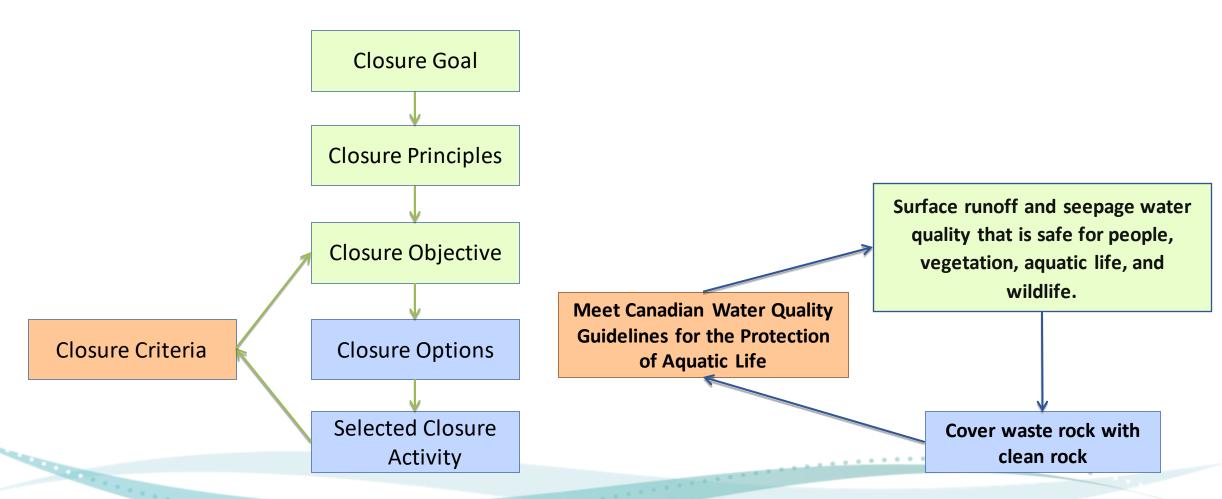








Land and Water Boards of the Mackenzie Valley



Closure Planning throughout the Project Life

Phases of Mine Life

Design & Construction

Mining Operations

Permanent Closure

Post-Closure Monitoring and Maintenance

Closure Planning Steps

Conceptual Closure Plan Interim Closure and Reclamation Plan(s)

Final CRP

......

Reclamation Completion Reports Performance Assessment Reports

Security Refunded

Closure Planning throughout the Project Life

Mine Life

Design & Construction

Mining Operations

Permanent Closure

Post-Closure Monitoring and Maintenance

Closure Planning

Conceptual Closure Plan Interim Closure and Reclamation

Plan(s)

Final CRP

Reclamation Completion Reports Performance Assessment Reports

Security Refunded

Ongoing Engagement

Progressive Reclamation

- Takes advantage of cost and operating efficiencies;
- Opportunities for learnings;
- Shortens the timeframe for achieving the closure objectives postclosure; and
- Opportunity to reduce the site liability/security.

Guidance Related to Security


Mackenzie Valley
















Changes to Security












Throughout the life of a Project security may change:

- a) Change to Project;
- b) Change in Closure Plan;
- c) Change in associated closure costs; and/or
- d) Progressive Reclamation.



Masì cho!

"Experience shows that closure is as much a managerial and stakeholder engagement issue as it is a technical one, requiring the continual testing of assumptions and recommendations to match evolving conditions and expectations."

International Council on Mining and Metals



Reclamation Securities Management: Overview

Lorraine Seale, GNWT Department of Lands

MVRMA Workshop: Closure and Reclamation June 8, 2022

Government of Northwest Territories

Overview

- MVRMA context
- What is a security deposit?
- How is security calculated?
- What is the form of security?
- How much security does GNWT hold?
- When can security change or be returned?
- Next steps

MVRMA context

- The components of the integrated and coordinated system in the Mackenzie Valley work together and consider many factors to make good resource management decisions, regardless of ownership or jurisdiction
- Many opportunities for Indigenous governments, residents, and others to participate in closure planning and security determination
 - environmental assessments (MVEIRB)
 - Land and Water Board processes
- GNWT participates in these processes
- Information and submissions are available on the boards' public registries

What is a security deposit?

- Funds held by the appropriate authority (GNWT, federal government, or other landowner) that can be used in the case of abandonment of a project to maintain and reclaim the site
- Can be held under land use permits, water licences, land leases (dispositions), and in some instances, Environmental Agreements for specific projects
- Securities are set and held for large and small projects

How is security calculated?

- For land use permits and water licences, the applicable Land and Water Board determines the security amount, after seeking input from the proponent and reviewers
 - GNWT submits estimates to Boards
 - proponents, Indigenous governments, and others may also submit estimates
- The amount is based on the estimated costs of closing and reclaiming the site (i.e., the closure cost estimate) using a model such as RECLAIM or the land use permit estimator.
- The amount must reflect the third-party contractor costs required to implement the Closure and Reclamation Plan
- The closure cost estimate is developed based on the current approved Closure and Reclamation Plan for the project.

What is the form of security?

- The GNWT has the authority to decide what forms of security are acceptable.
- All security held by GNWT must be absolute, irrevocable, and unconditional.
- The GNWT's preferred forms of security are:
 - Cash
 - Irrevocable letters of credit (ILOCs)
- Other forms can be considered on a case-by-case basis.

How much security does GNWT hold?

• As of June 1, GNWT holds a total of approximately \$738 M in reclamation securities.

Mine	LWB Security Deposit	Other (eg leases, environmental agreements)	Total held by GNWT
Gahcho Kué (De Beers)	\$81 million	\$0	\$81 million
Ekati Mine (Arctic)	\$262 million	\$20 million	\$282 million
Snap Lake Mine (De Beers)	\$74 million	\$20 million	\$94 million
Diavik Mine (Diavik)	\$199 million	\$29 million	\$228 million

 The Government of Canada holds the security for the Imperial Norman Wells Operations (\$180 M).

When can security change or be returned?

- Security amounts may change due to:
 - new development or changes to development;
 - change/refinement in Closure and Reclamation Plan; or
 - change/refinement in associated closure costs.
- Security can be returned following:
 - Progressive reclamation
 - Final closure of a site
- Reclamation must be verified and reviewed before security can be returned
 - Board processes and public registries
 - Landowner processes

Next steps

- GNWT participation in regular updates to Board guidelines and other policy tools
- Continuing development and implementation of GNWT legislation, regulations, and policy, within the context of integrated and coordinated resource management

Mársı | Kinanāskomitin | Thank you | Merci | Hąį' | Quana | Qujannamiik | Quyanainni | Máhsı | Máhsı | Mahsì

Let's hear from you!

Share one key takeaway from today's session


1

Open a web browser on your phone or computer

2 Go to

www.menti.com and Enter code

4978 8639



Agenda Day 2: June 9, 2022

1. Welcome Back

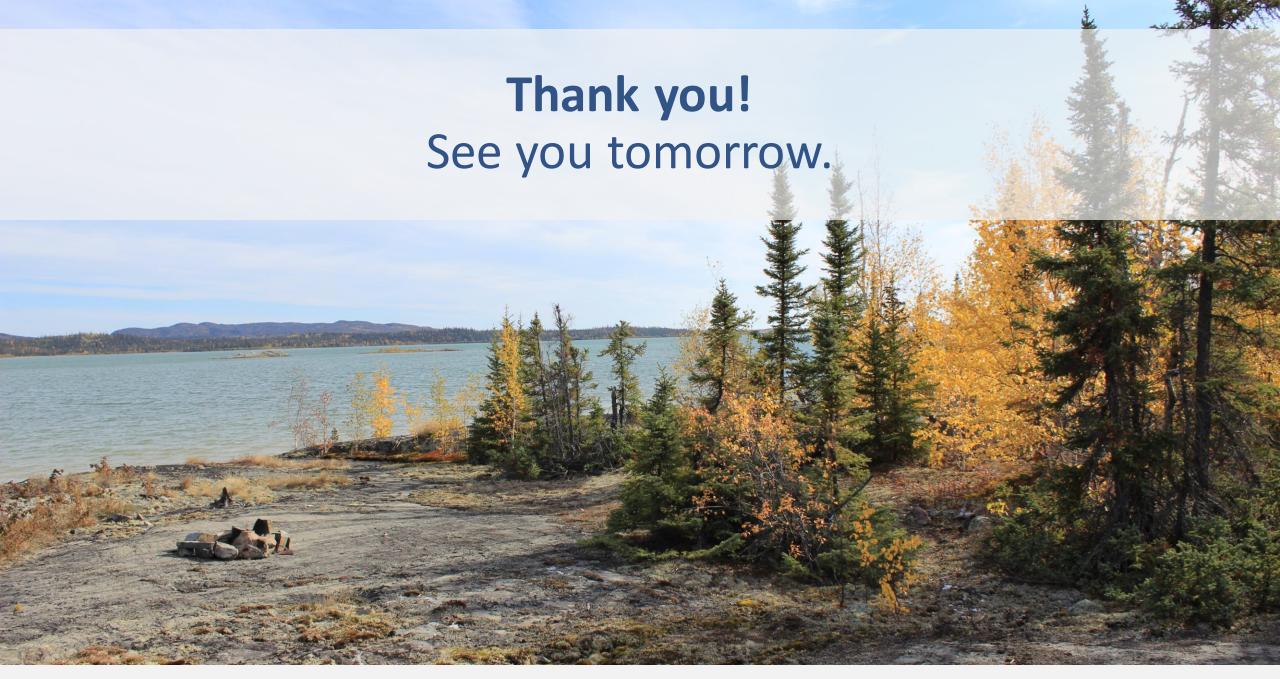
2. Armchair Discussion: Traditional Knowledge in Closure Planning

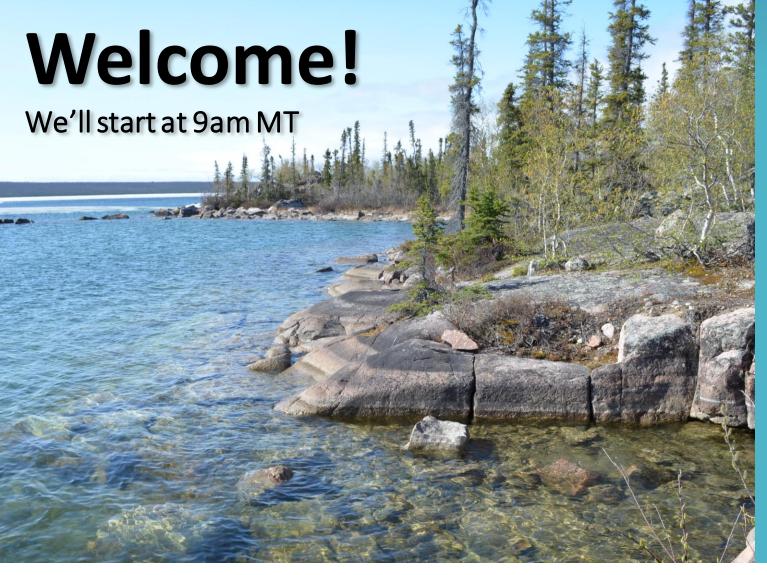
Speakers: Rosy Bjornson, Dr. John B. Zoe, and Dr. April Hayward

- 3. Break
- 4. Reflections and Looking into the Future: Closure and Reclamation in the Mackenzie Valley

Speakers: Pauline De Jong, Gord Macdonald, and Ryan Fequet

5. Closing





While you have a moment:

Check out the Closure & Reclamation 101 Introduction Video sent to you ahead of the workshop

Tech issues?

Contact **Rebecca Lafontaine** (+1 819 209 0309 text / rlafontaine@stratossts.com)

Music: Leela Gilday; North Star Calling Album (2019)










2022 Virtual Mackenzie Valley Resource Management Act (MVRMA) Workshop Series: Closure and Reclamation

Day 2 - June 9, 2022









Agenda Day 2: June 9, 2022

1. Welcome Back

2. Armchair Discussion: Traditional Knowledge in Closure Planning

Speakers: Rosy Bjornson, Dr. John B. Zoe, and Dr. April Hayward

- 3. Break
- 4. Reflections and Looking into the Future:
 Closure and Reclamation in the Mackenzie
 Valley

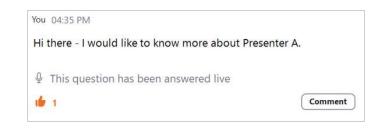
Speakers: Pauline De Jong, Gord Macdonald, and Ryan Fequet

5. Closing

How to engage in our Zoom Webinar Today!

- Chat: Use this for informal conversations; share your info when prompted
- Q&A: Use this for submitting a question for a speaker/panelist <u>at anytime</u>
 - Use the 'thumbs up' button if you agree to someone else's question to vote it up
 - We will not be able to answer all questions during this webinar, but all questions and comments will be reviewed





Let's Hear From You!

Share one thing that caught your interest from yesterday's discussion

1


Open a web browser on your phone or computer

Go to

www.menti.com

and Enter code

4978 8639



Armchair Discussion Panelists



Rosy Bjornson Environment Manager, Ni Hadi Xa



Dr. John B. Zoe Senior Advisor, Tłıcho Government



Dr. April Hayward
Chief Sustainability Officer,
Mountain Province
Diamonds Inc



Let's take a short break!



Reflections and Looking into the Future: Closure and Reclamation in the Mackenzie Valley Guest Speakers



Pauline De Jong
Regulator, Office of the
Regulator of Oil and Gas
Operations



Gord Macdonald
Principal Advisor, Sustainable
Development, Diavik Diamond Mine



Ryan FequetExecutive Director, Wek'èezhìi
Land and Water Board







Contents

- OROGO's role in closure and reclamation
 - Under the Oil and Gas Operations Act (OGOA)
 - As part of the integrated resource co-management framework in the Mackenzie Valley
- Upcoming oil and gas closure and reclamation activities in the Mackenzie Valley.

Role Under OGOA: Site Closure

OROGO regulates the abandonment and decommissioning of oil and gas infrastructure:

- Wells
- Pipelines (including gathering systems)
- Other facilities (separator shacks, tanks, batteries, etc.)

More information on OROGO's requirements:

- Well Suspension and Abandonment Guidelines and Interpretation Notes (revised May 2022)
- Application Guidelines and Interpretation Notes Well Suspension and Abandonment (February 2021)

With Other Regulators

- Oil and gas activities are usually also regulated by other regulators.
- Abandonment activity is often completed early in the overall closure and reclamation process.
- OROGO coordinates with:
 - Other regulators
 - The oil and gas land tenure system

Upcoming Closure Activity

Driven by deadlines in the Well Suspension and Abandonment Guidelines and Interpretation Notes.

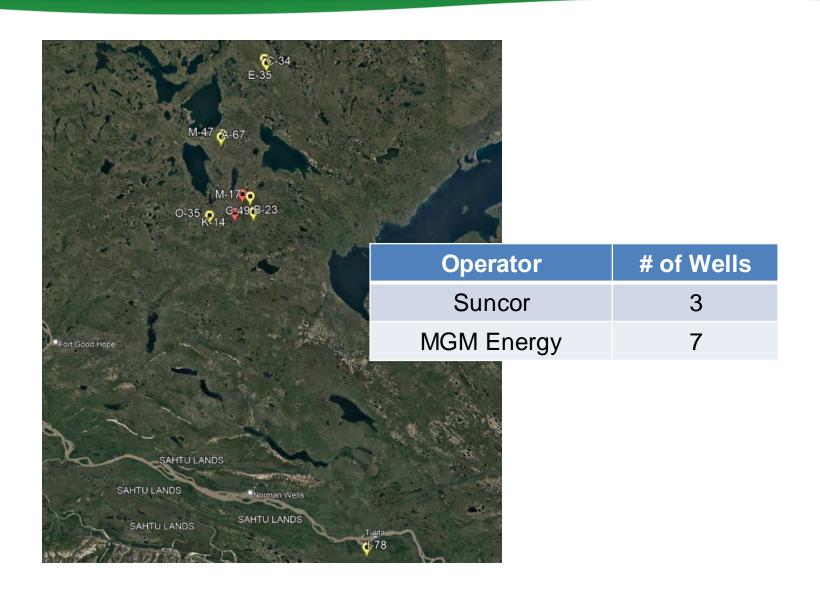
- 50+ abandonments in 2022-23.
- 10 abandonments in 2023-24.
- 20 abandonments in 2024-25 and 2025-26.

Upcoming Closure Activity: Gwich'in

Aurora College Training Well (Inuvik)



Upcoming Closure Activity: Sahtu



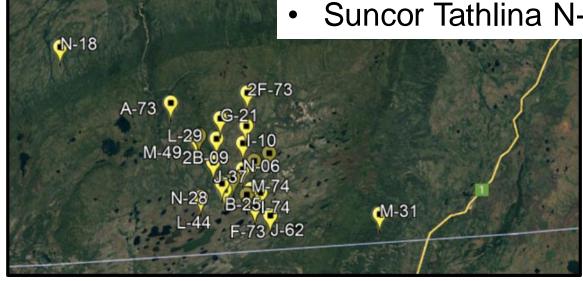
Upcoming Closure Activity: S. Slave

Cameron Hills Field:

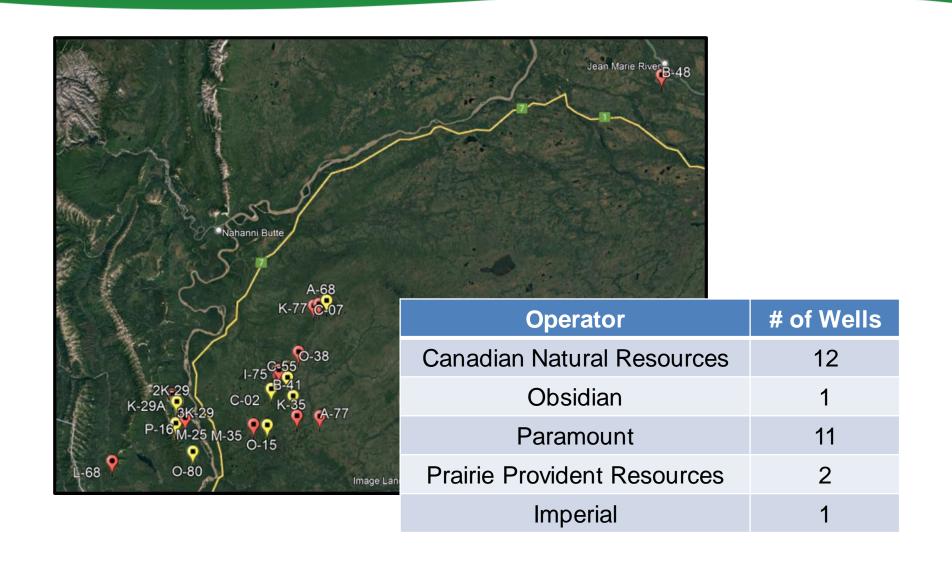


- 17 abandonments in 2024-25
- 3 abandonments in 2025-26

Suncor Tathlina N-18 (2022-23)



Upcoming Closure Activity: Dehcho





Questions?

Contact us at:
OROGO
4th floor, Northwest Tower
867-767-9097
orogo@gov.nt.ca

Our website: www.orogo.gov.nt.ca

Follow us on Twitter: @OROGO_NWT

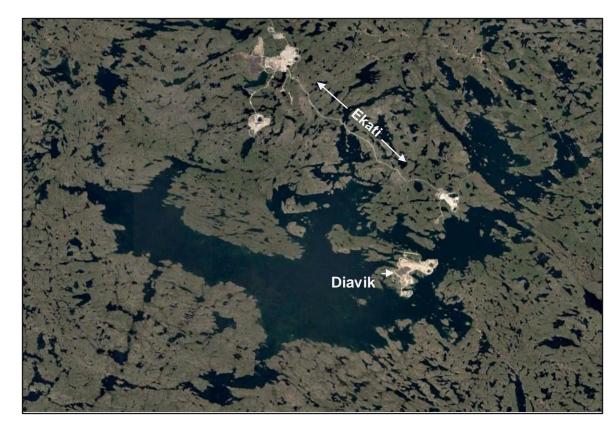




Progressive Reclamation

- Diavik defines this as closure activities undertaken concurrent with mine operations as opposed to after mine operations are complete.
- Presentation will provide overview of opportunities and challenges.
- Include a case example from Diavik:
 - North Country Rock Pile (NCRP)





Opportunities

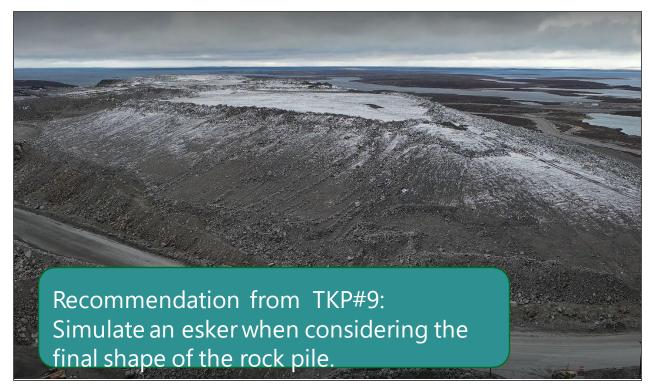
- Schedule shortens the time required to complete closure activities.
- Efficiency utilizing materials already loaded in haul trucks, eliminates double handling.
- Backhaul taking advantage of empty trucks leaving mine site.
- Cost taking advantages of mine operations equipment and operators.
- Employment extend duration of operating positions.
- Monitoring early start to collection of closure performance data.
- Commitment demonstration of closure intention.


Challenges

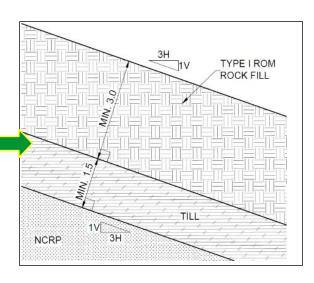
- Production mind set operations are appropriately focused on production.
- Cost deferral typical preference to delay closure expenditures.
- Limits mine optionality commits to doing closure vs sale or other.
- Demotivating challenging to retain employees as operations ramp down, emphasis on progressive closure makes this even harder.
- Reluctance general reluctance by governments and operators to accept closure as a reality.
- Regulatory key regulatory instruments are not designed for progressive reclamation, assume closure activities occur post-operations.
- Risk current regulatory system burdens operators to accept varying degrees of risk when advancing progressive reclamation due to regulatory uncertainty.
- Security slow and uncertain return of security process limiting benefits to conducting progressive reclamation.

North Country Rock Pile

- Closure construction started in 2017.
- Sloped till (1.5m thick) + non-acid generating rock (3m thick) cover to keep potentially acid generating rock (T3) frozen within pile.
- Cover being built using direct haul of waste rock from A21 pit.
- Aim is to make pile fit in with landscape, like a natural esker.
- Expected to be complete in 2023.







Progressive Reclamation enabled direct haul of reclamation materials.



North Country Rock Pile

- NCRP is roughly 80 metres high in some areas and 2,000 metres long.
- Cover has been designed in collaboration with members of TK Panel.
- Slope of NCRP cover allows for safe passage of caribou.
- Area is part of caribou migration and feeding corridor.

"The mine is right on the caribou migration route. The caribou will eventually go back to this landscape if the mine does a good job with closure. So the caribou will go back onto the same migration route. So we have to make a recommendation on caribou to make sure the closure is good so the caribou comes back."

— Phillip Liske, YKDFN Elder (TKP#2, June 2012)

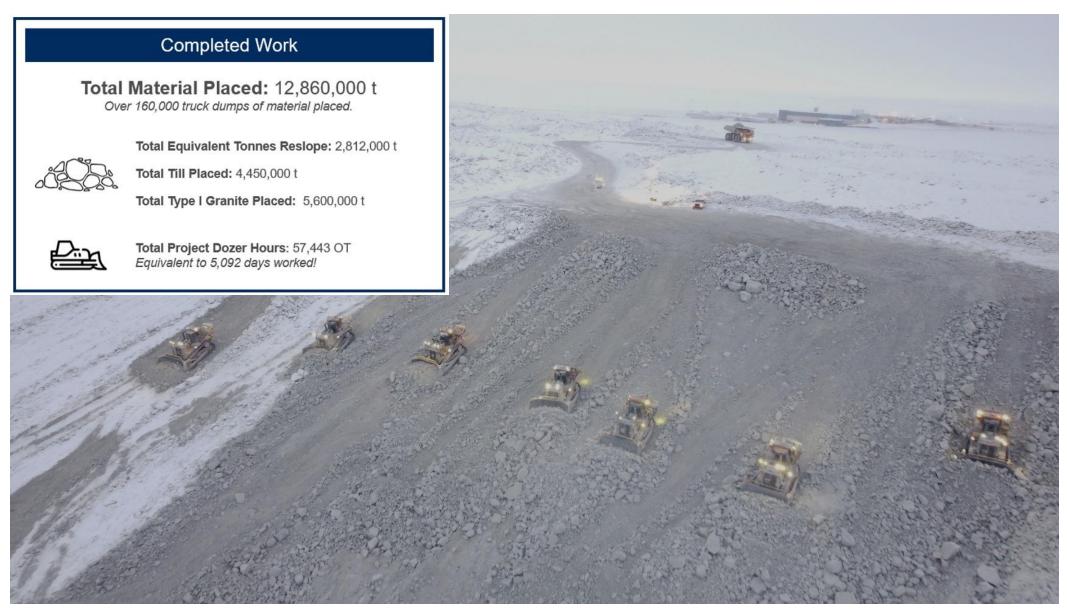


North Country Rock Pile - Progressive Reclamation





Progressive Reclamation Effort (2018-2022)





Land and Water Boards of the Mackenzie Valley

Ongoing and Upcoming Initiatives











Ongoing Initiatives





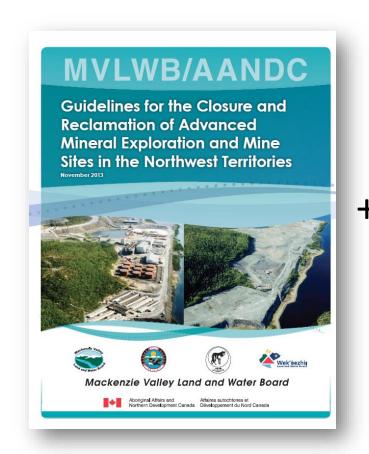
Ongoing Initiatives






Land and Water Boards of the Mackenzie Valley

Upcoming Initiative






+ from last 10 years

Upcoming Initiative - Relinquishment



LET IT GO???




Masì cho!

Always plan ahead. It wasn't raining when Noah built the Ark

Richard Cushing

Wrap up and Closing Reflections



Next Steps

Final Report:

 Once complete, will be emailed to all participants and available on the Outreach page of the Land and Water Boards' websites

Future 2022 virtual workshops:

Given the ongoing Covid-19 circumstances, the MVRMA Workshop Planning Committee had decided to host a series of four virtual half-day workshops in 2022 rather than the typical several-day long in-person workshop once per year. The topics of the virtual workshop were based on a survey conducted in Fall of 2021.

- Sept. 28 & 29 topic is engagement and consultation
- Dec. 14 & 15 is climate change
- Registration details for the Sept. workshop will come closer to the date

